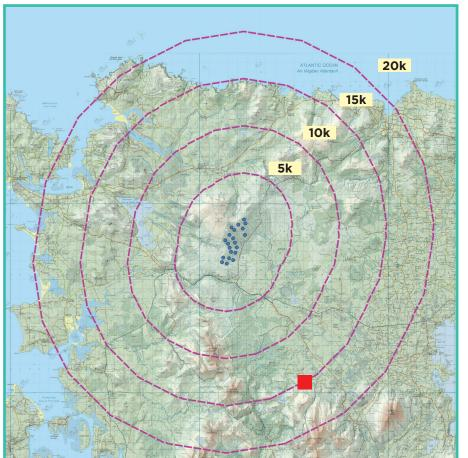
View **Point**

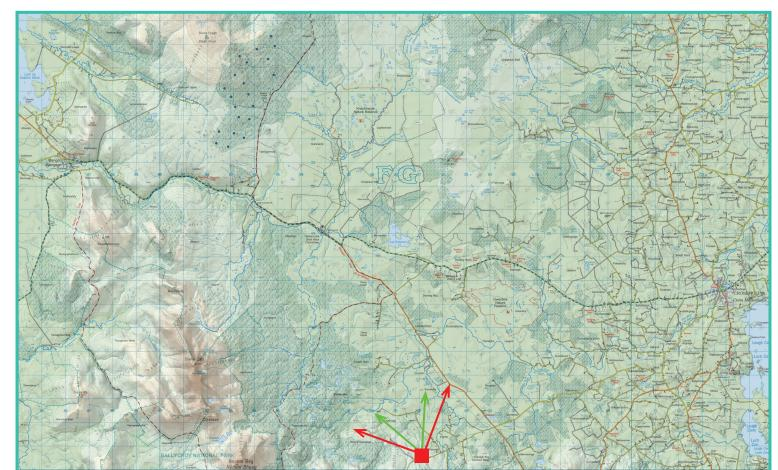
Photomontage 4

View Point: View from Nephin Drive local road in the townland of Fiddaunnageeroge, approximately 15.5 km south-east of the nearest proposed turbine. This viewpoint is located on a Co. Mayo designated scenic route.

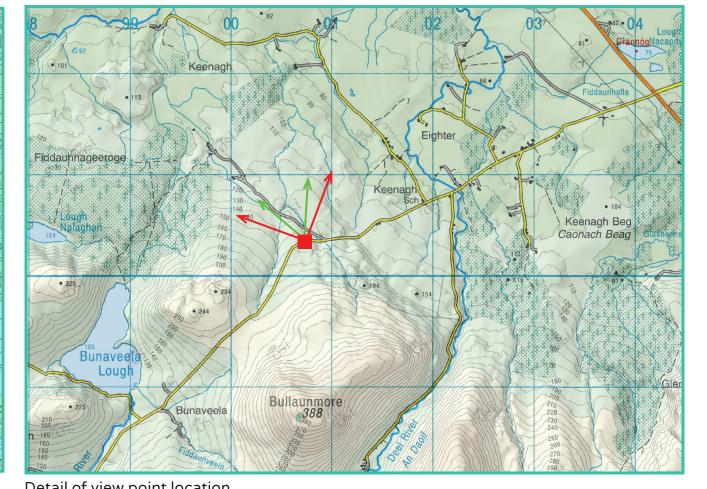
	500 700(5) 040 262(4))
View point grid reference	500,700(E); 810,363(N)
Date of image taken	29.9.2021
Time of image taken	11:28am
View point elevation	170m
Angle of Views	90° / 53.5°
View Direction (Image Centre)	335°
Horizontal extent of proposed turbines	13°
Distance to nearest proposed turbine	15.5km (T18)
Number of proposed turbines visible	21/21
Turbine Hub Height	115m
Turbine Tip Height	200m
Turbine Rotor Diameter	170m
Montage Type	Type 4*: Photomontage / Photowire /Survey / Scale Verifiable
Camera & Lens	Canon 5D Mark III / Full Frame Sensor with a 50mm Lens
Tripod	Manfrotto 190X extended to approx 1.5m.
Guidance	* Visual Representation of Development Proposals, Landscape Institute Technical Guidance Note 06/19, 2019
Map Licence	© Ordnance Survey Ireland. All rights reserved. Licence number CYAL50267517



View point relative to 20km radius.



View point relative to wind farm site.



Detail of view point location.

Map Legend

Area shown in 90° view

Area shown in 53.5° view

View Point

Wireframe Legend

Proposed Wind Farm

Permitted Wind Farms

Existing\Operational\Under Construction Wind Farms

Other Proposed Wind Farms

Prepared by

Planning & Environmental Consultants Tuam Road, Galway.

Tel: (091) 73 56 11 E-mail: info@mkoireland.ie Website: www.mkoireland.ie



90° View Extent



